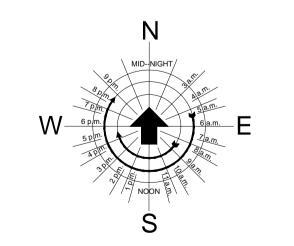


O1 AERIAL IMAGE & CONTEXT USES approximate scale: 1:10,000



Checked by: JOM

Legend
Public park, public woods, playing pitches

Existing train line & Train stations

Hospital, Hospices

Neighbouring existing residential developments

Retail centres, local shops, cafes

Industrial centres


Schools - Primary & Secondary

Schools - Third level


CONTRACTOR CONTRACTOR

Low density residential development

Bus Stop (Red) with Walking route from centre of site (dotted Blue)



CONDITIONS OF USE OF THIS DRAWING: 1. The use of or reliance upon this drawing shall be deemed to be acceptance of these conditions of use unless otherwise agreed in writing, such written agreement to be sought from and issued by the Architects prior to the use or reliance upon this drawing. 2. O'Neill O'Malley Ltd., their agents, Architects, employees or directors shall not be liable for any loss damage or injury consequential or otherwise, howsoever caused for failure to comply with any or all of these conditions. 3. This drawing, the design and contents contained herein are copyright, all rights reserved. No part hereof may be copied or reproduced partially or wholly in any form whatsoever en without the prior written consent of the copyright not on the drawing has been proqued for construction purposes the licence will only be valid for a single three dimensional reproduction and shall expire once a single reproduction has occurred. Such is drawing has been produced portion to such early the contractors of O'Neill O'Malley Ltd. 5. Do not scale off this drawing. Figured metric dimensions only should be taken off this drawing is in the reliave upon for illustration purposes only. 6. This drawing is to be relied upon only for the purposes for which it was prepared. This drawing is not to be relied upon for construction purposes and no implied or expressed warranty is given as to the article upon only for construction purposes. 2. All contractors, whether main or such only the contractors, must visit the site and are responsible for taking and checking any and all dimensions and levels that relate to the works. 8. Where this drawing contains discrepancies shall be unauthorised. 9. References to National standards, whether to Irish (IS) British (BS) or otherwise, or codes of practice (CP) shall be deemed to refer to the relevant standard or code current at the date of issue of the drawing not withstanding any reference to the contrary or to any earlier standard. 10. Any reference to the "Architects" on this or a



Scale:

1:10,000

Project: Proposed Development at Rosshill, Galway City

Client: Kegata Ltd.

Date: December 2019

Paper size: CTB file: LTScale:

O'Neill | O'Malley Ltd

Architecture + Project Managemen

3.09 AERIAL CONTEXT ANALYSIS - From City Centre

Project No. 18128 3029 
Gallions Hotel, Gallions Road, London E16 2QS United Kingdom T: +44 (0)78 80926678 E: info@onom.ie W: onom.ie Rev. 3029 
Gallions Hotel, Galway Technology Park, Parkmore, Galway. Republic of Ireland T: +353 (0)91 771033 E: info@onom.ie W: onom.ie